



UNIVERSITY OF HELSINKI





# Geocoding, Publishing, and Using Historical Places and Old Maps in Linked Data Applications

Digital Humanities in the Nordic Countries (DHN 2018) March 8th, 2018

<u>Esko Ikkala</u>, Jouni Tuominen and Eero Hyvönen firstname.lastname@aalto.fi

# The problem of place name ambiguity

• Geographical information in web pages, databases and unstructured text is often expressed by means of place names

#### • Problems with place names

- one place -> many different names
- one name -> many places
- places change in time » E.g. regional and other changes of Helsinki
- names change in time » E.g. place names of the Karelian region

#### Difficult or impossible to

- index document collections by location
- perform geographic information retrieval accurately
- Need unique identifiers for places

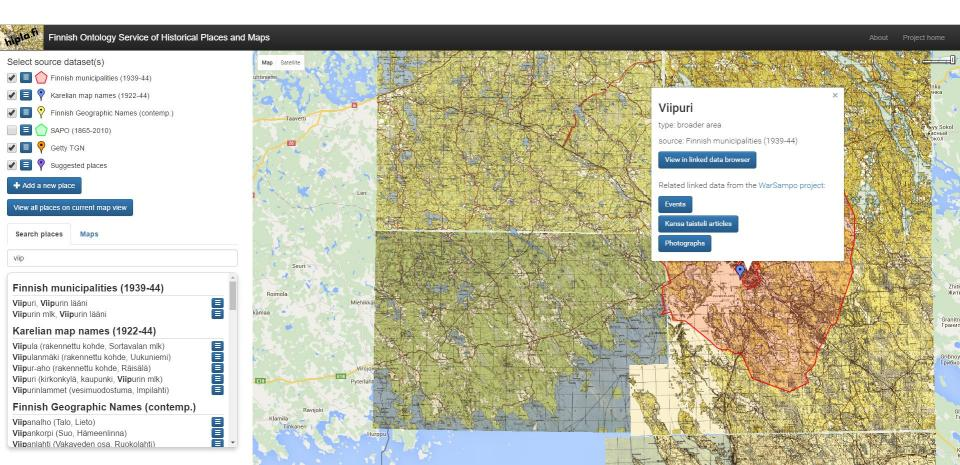






#### Proof-of-concept: hipla.fi

#### Search and browse ~5 million places and 460 old maps.

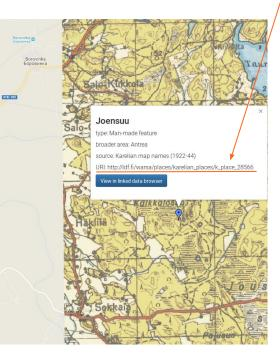


#### hipla.fi: replace place names with unique IDs

# Autocomplete text search with multiple data sources:

| Search places  | Maps  |      |
|--|---|------|
| joensuu  |   |      |
| Finnish mun  | icipalities (1939-44)   |      |
| Joensuu, Kuopi   | on lääni  |      |
| Karelian ma  | p names (1922-44)   |      |
| Joensuu (Man-r<br>Joensuu (Man-r<br>Joensuu (Man-r   | nade feature, Kuolemajärvi)<br>nade feature, Rautu)<br>nade feature, Valkjärvi)<br>nade feature)<br>nade feature, Antrea) |      |
| Finnish Geo  | graphic Names (contemp  | .)   |
| Joensuu (Talo, 3<br>Joensuu (Talo, 3<br>Joensuu (Talo, 3<br>Joensuu (Vaka)<br>Joensuu (Talo, 3 | Sipoo)<br>Salo)<br>veden osa, Salo)   |      |
| Finnish Spat   | tio-Temporal Ontology (SA   | APO) |
| Joensuu(1848-<br>Joensuu(1922-<br>Joensuu(1954-<br>Joensuu(2005-<br>Joensuu(2009-)             | 2004)<br>2008)  |      |
| Getty TGN  |   |      |
| <b>Joensuu</b> (inhab<br>Suomi, World)   | ited places, Pohjois-Karjala,   |      |

Disambiguate search results on modern and historical maps:



# Suggest missing places:

| Place name       |  |
|------------------|--|
| Pyhäsaari        |  |
| Alternative name |  |
| pyhasaari        |  |
| Description      |  |
| kuvausteksti     |  |
| Municipality     |  |
| Valamo           |  |
| Broader area     |  |
| Valamo           |  |
| Place type       |  |
| saari            |  |
| Comment          |  |
|                  |  |

ehdotus

#### Suggestor

Esko

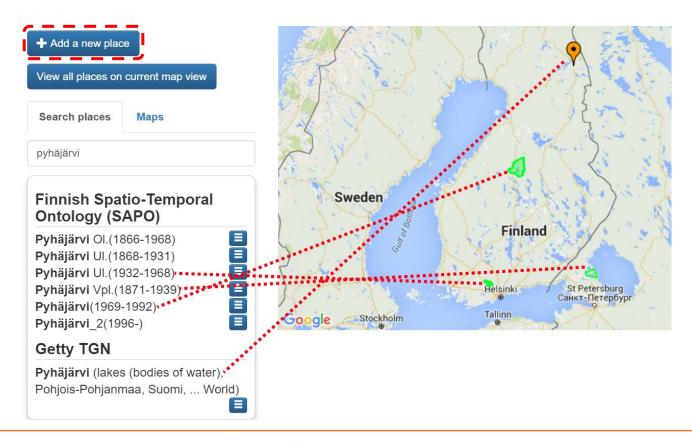
#### Coordinates (click on the map)

61.410850899745434 31.055364846397424

#### Target dataset

Karelian map names (1922-44)

# Indexing with missing and ambiguous places



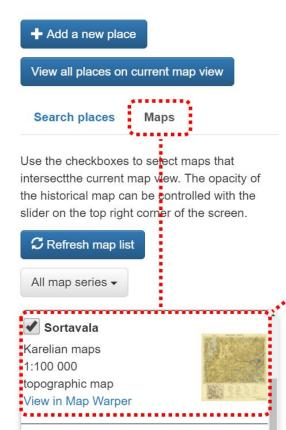


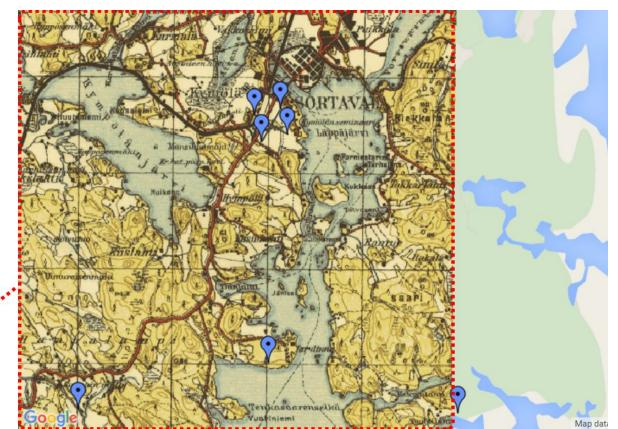
Department of Computer Science



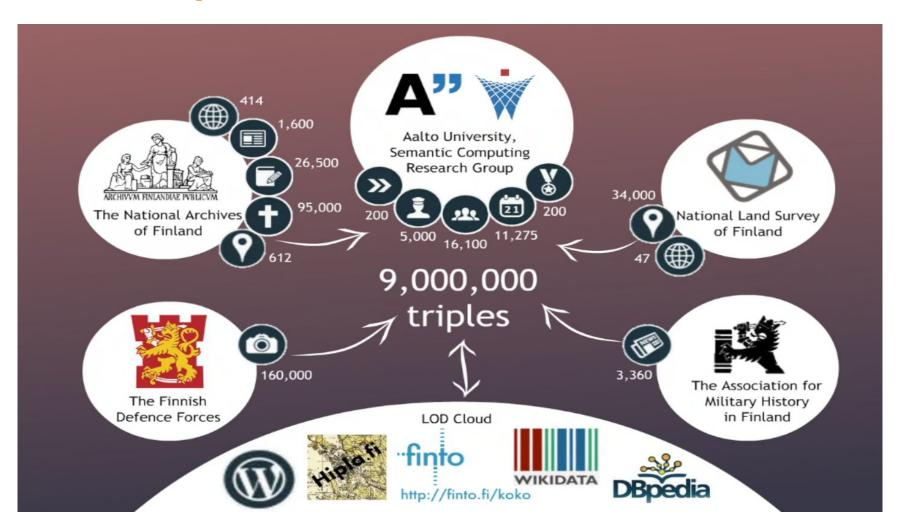
### **Utilizing historical maps**

- Historical place names can often be seen only in historical maps
- $\rightarrow$  hipla.fi is integrated with an open source map aligning tool: Map Warper





# WarSampo: Finnish World War 2 as Linked Open Data



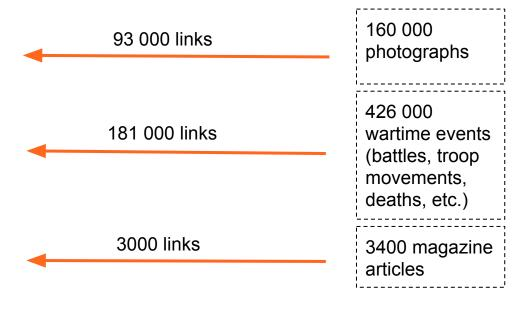
# hipla.fi place ID

#### Automatic & manual linking

WarSampo sources

#### Finnish WW2 place ontology compiled from:

- National Archives of Finland's data of 612 wartime municipalities
- Finnish Spatio-Temporal Ontology describing the regions of the Finnish municipalities in different times
- Dataset of geocoded Karelian region map names (35,000 map names with coordinates and place types)
- Current Finnish Geographic Names Registry (PNR) (800,000 places).





Department of Computer Science



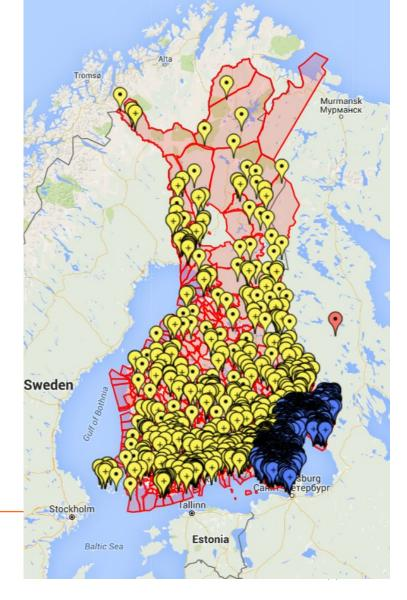
### WarSampo

#### Map based perspective to WW2 data

- 2400 places
- 280 000 links to contextual information related to places (photographs, events, articles, etc.)

#### WarSampo portal (sotasampo.fi/en)

- 8 interlinked perspectives to WW2 data
- 130 000 visitors in 2017
- Users came across errors in automatically created links and sent corrections, which were verified and added to the data



# Thank you!

# **More information:**

- Proof of concept online:
  - o <u>hipla.fi</u>
- Search widget for developers:
  - $\circ \quad \underline{https://github.com/SemanticComputing/federated-sparql-search-widget}$
- Open source map georectifier:
  - <u>http://mapwarper.onki.fi/</u>
- Project and publications:
  - <u>http://seco.cs.aalto.fi/projects/histoplaces/en/</u>







